Village of Mamaroneck Tree Committee 28 July 2022 Agenda

*Approval of the June 23, 2022 Minutes (Attachment 1)

*Comments from Residents (Please limit in-person comments to 3 minutes)

*Correspondence

- 130 Beach, Implicit Bias, BROW, and other matters (Attachment 2)

- 130 Beach regarding 1044 Cove Road Building Permit (Attachment 3)
- 629 The Fairway regarding replacement trees (Attachment 4)
- 1505 Stoneybrook regarding dispute about replanting requirement (Attachment 5)
- 822 The Parkway, Thank you (Attachment 6)

*Old Business

Maintenance, Removal, or Evaluation Please provide street numbers when reporting tree-related issues

- VOM maintenance pruning plan
- Mulch maintenance around ROW trees (Attachment 7)
- 400 Orienta tree roots disrupting sidewalk (June agenda)
- Orienta @ Sylvan (Attachment 8)
- 430 Orienta pine tree cluster (Attachment 9)
- 935 The Parkway, Sudden Death (Attachment 10)
- 511 Prospect, treatment for ROW callery pear (Attachment 11)

Public and Private Tree Removals, Applications, Violations

- List (Attachment 12)
- 515 Prospect, ROW tree topped (Attachment 13)
- 1040 Nautilus Permit Appeal (Attachment 14)
- 705 The Parkway, removal without permit (Attachment 15)

Tree Law

- Permit to be posted by property owner?
- 515 Prospect, Tree Topped
- 1040 Nautilus Permit Appeal

Tree Nursery update

Tree Tags update

*New Business

Invasive Pests

- Emerald Ash Borer

- Spotted Lantern Fly (Attachment 16)

<u>Citizen Pruners Workshop – schedule date (Fall)</u>

Heritage Tree List

- Need to prepare list plus nomination procedures
- Gillie's Park Orienta (Attachment -17)

<u>*Other Business</u> (committee members please add any items not otherwise included in the agenda)

*Calendar Notes

- August -, 2022 Next meeting; 7:30 pm in person, location TBA
- September 15, 2022 Online book discussion 7:00 pm, The Hidden Life of Trees
- TBA date for field meeting regarding sidewalk interference from tree roots (Knollwood @ Crown Ct)

<u>Attachment 1</u> Draft June 23, 2022 MINUTES

MINUTES OF MEETING OF THE TREE COMMITTEE HELD REMOTELY ON June 23rd AT 7:30PM PRESENT: Nora Lucas, trustee Gail Koller, co-chair Beverley Sherrid, co-chair Marlene Star Ellen Axelrod Arlene Novich, Town of Mamaroneck

- 1. Call to Order: 7:34PM
- 2. Approval of May Minutes Approved
- 3. Visitor at the meeting Arlene Novich

Arlene, chairman of the Town of Mamaroneck Sustainability Committee mentioned the map of heritage trees should include estimated age of tree and facts about it. Question was raised if heritage can be on both public and private property.

4. Correspondence:

540 Lawn Terrace – They are so happy with tree received they are requesting two more trees

- 5. <u>Old Business: Maintenance, Removal, or Evaluation</u> Please provide street numbers when reporting tree-related issues
 - a. 127-139 Highview tree was added to list of trees to take down
 - b. Palmer Terrace, Palmer Court: multiple trees to be pruned-Gail will give update on Palmer Terrace pruning list

Public and Private Tree Removals & Applications -

- List of Tree approved and denied removals was provided.
 Removing private trees requires ROW and permit application
- Top of Ridge Redevelopment awaiting permit for redevelopment to take down trees. Two large trees may be requested to be taken down and they may be protected. require permit.

ConEd Underground Wires

- Research on effects of bad pruning

- Looking to provide documents with scientific information on the impact of bad pruning regarding disease and decay of trees.

Tree Law - Replacement Planting

- 818 Walton/Almstead – lot size concerns for two replacement trees. Donating trees may be a viable solution. Jerry to inspect planted trees.

- 1505 Stoneybrook – 10 trees were removed due to health and safety issues and owners claims that trees may be too much for the parcel of land. Informed owners that TC is not involved in tree law enforcement. Tom Murphy responded to a letter reiterating the tree law and its importance. Jerry will assess what will be planted and then inspect the plantings.

- Weekend protocol currently is to call the police if there may be an unpermitted removal in process – Jerry advised that permit should be displayed which helps educate the community about the approval process.

- BROW status still unresolved following BOT request to NYS for opinion

j. <u>Tree Nursery update -</u> Location will be Bud Walker Park near I-95. Requirements were discussed. Raised beds and pot sleeves for seedlings. The trees will be young with 11/2" caliper and easy to transplant. Will need a watering system. Chicken wire for protection. Coordinate with Renee Crabtree who is the contact for the Community Garden.

6. New Business:

- a. <u>VOM Budget</u> Was approved on June 1st, 2022, and established a line for maintenance pruning
- b. <u>Library Centennial Tree</u> A Tupelo tree will be planted in HIP with a plaque. Jeff Ahen, General Forman of VOM Parks, will recommend a good place for the tree.
- <u>Citizen Pruners Workshop</u> Will take place in the October/November time frame. 3 people are already interested. It was mentioned that suckers or dead branches can be pruned at any time of the year.
- d. <u>American Chestnut Seeds</u> Research is being done to bring back the American Chestnut Tree. It was the dominate tree during the 20th century. Chinese and American chestnuts were

blended to protect trees from the blight which wiped out the American Chestnut. We will try to get seeds for our nursery.

- e. <u>A Book Discussion on *The Hidden Life of Trees*</u> by Peter Wohlleben will be an on-line event hosted by the MPL and led by Beverley Sherrid. It will take place on - Sept 15, 2021 at 7PM via Zoom.
- f. <u>Heritage Tree List</u> Process and requirements need to be defined. Scarsdale shared their process which TC will use and modify. A sub-committee was requested to define characteristics: size, caliper, species, nomination process etc. Also mentioned to consider a heritage tree street.
- g. <u>Financial effects of planting trees around private residences</u> still pending
- h. TBA date for field meeting regarding sidewalk interference from tree roots (Knollwood @ Crown Ct) will be re-scheduled
- 7. <u>Other Business</u> It was mentioned that the Tree Management Plan is outdated. Nora will distribute the final plan to the TC

8. Calendar Notes:

- IN PERSON Next meeting Thursday, July 28th, 2022 at 7:30PM – location TBA
- September 15, 2022 Online book discussion 7:00 pm, *The Hidden Life of Trees*
- 9. ADJOURNED 8:19 PM

<u>Attachment 2</u> <u>130 Beach, Implicit Bias, BROW, and other items</u>

Dear Chairs and Members of the Tree Committee,

I am writing to update my last two year's emails about implicit bias in tree planting, planting practices and BROW plantings because the problems persist.

I have the Spring 22 Planting List from your 4/28/22 meeting. I have visited a number of the locations and it is clear this list was not followed. I looked on subsequent agendas for an updated list. I have asked for an accurate list of where trees were planted, anything the TC can do to expedite making it available is appreciated.

Beyond Right of Way (BROW) Plantings

For the new TC members who aren't aware, in 2018, after spending considerable time and money the Village adopted a Tree Management Plan (TMP) <u>here</u>. In part, the TMP said this about BROW planting -

"Should VOM decide to pursue such a program, the first step is to have the village attorney review the Association of Town's finding that "local municipalities have the authority to enact a local law to provide trees to property owners according to the Municipal Home Rule Law, §10(i)(a)(ii)(12) of the NY Const., Art IX, §2 under their police powers" (Wegener 2014). And then to have the trustees pass a resolution approving such a program."

I don't believe that the first step above has taken place. Without following the above actions, when the Village does BROW planting it is in violation the NY Gift and Loan Clause that prohibits the use of public funds for private benefit.

The 2022 Planting List indicates two BROW plantings, visiting the locations I identified potentially three other BROW plantings.

I am copying the Village Attorney and BOT in case I got this wrong and the Village has met the legal requirements to do BROW plantings.

Implicit Bias in tree planting

Almost all scheduled street tree planting locations are again in the most affluent Village neighborhoods, almost half of them in Orienta. Over the last ten years over a hundred trees have been planted in the Shore Acres and Orienta and almost none in the Mamaroneck Avenue School neighborhood and other less affluent, underserved neighborhoods.

Tree Sizes

The Planting list again calls for more small trees than large trees. I believe the TC is aware that small trees provide negligible environmental benefits compared to large trees and do little to increase tree canopy coverage. One of the co-chairs wrote resident "We are always looking for large tree [planting] opportunities." There is no shortage of locations in the ROW for large trees, there are dozens in the Mamaroneck Avenue School neighborhood, dozens along Raleigh Road as well as elsewhere.

Here are few observations about the Spring 22 list

The list calls for four large trees to be planted at 1055 Nine Acres Lane however none of them were planted, It appears that two small trees were planted instead.

The BROW planting at 1508 Raleigh Road called for and a small tree was planted. There are no overhead wires on that side of the street.

The planting at 1346 Raleigh called for and two small trees were planted. There are no overhead wires on that side of the street.

The planting at 141 Saxon Drive called for and a small tree was planted. There are no overhead wires on that side of the street.

Six opportunities missed.

Tree Placement

The Planting List called for two London Plane trees to be planted 25' apart at 536 Orienta Avenue. Below in an image of the two trees.

This is what the Tree Management Plan says about the spacing of trees.

Planting Specifications. VOMTC has created guidelines for tree plantings that were approved by the village trustees in 2010 as an addendum to Code 318-7. This guideline follows:

• No trees that mature at a height greater than 30 feet are to be planted below Con Edison distribution lines.

• Trees that mature at less than 40 feet shall be planted at least 30 feet from any adjacent tree.

 \cdot Trees that mature at more than 40 feet shall be planted at least 40 feet from any adjacent tree.

The same guidelines are linked to on the TC's webpage. It is hard to understand why these two trees were scheduled to be planted as they are.

London Plane trees are giant trees growing to 100 feet tall and 60-80 feet wide. If anyone has any doubts please take a walk by the two giant London Planes in the triangle at Orienta and Old Post Road, they are planted 70' apart. Planting tree too close creates future disease and maintenance issues as the tree mature and conflict with each other.

The Planting Specifications adopted by the TC and the BOT years ago are common sense and should be followed.

The Tree Management Plan similarly contains important information for guiding the TC's work.

Sincerely,

Stuart Tiekert



<u>Attachment 3</u> <u>130 Beach, Questions Regarding Building Permit</u> at 1044 Cove Road South

Dear Mr. Tavolacci,

Thank you for the response but you mostly addressed issues that I didn't raise.

I never mentioned the Planning Board or suggested they review this application. I didn't raise an issue about a buffer to the CEA, I raised the issue about the Wetland's buffer. I didn't raise any issue about the height of the retaining wall.

The plan schedules the tree for removal, that will certainly impact it's health. The question is, why was it scheduled for removal?

I don't consider an architect demarcating a wetlands line on a set of unsigned, unsealed plans proof of anything nor do I think you should.

I don't think it is appropriate that the applicant's engineer makes the determination on whether a consistency review is necessary.

I think we can agree that the BAR has little knowledge about environmental issues, no one should expect them to. If I had not flagged this application why would any of the other land use boards even have received it?

What you didn't address was the main point of my email which was why such an incomplete, inaccurate application for a project to construct 300+ feet of retaining walls in a regulatory wetland and adjacent to a CEA sent to the BAR without a consistency review? Where are the checks and balances that would have prevented that.

I believe you should consider reviewing the Building Departments procedures on vetting applications.

Sincerely,

Stuart Tiekert Frank Tavolacci Mon 6/27/2022 11:57 AM

Stuart. Items in your email are always addressed when appropriate. This application was changed on May 18,2022 in the following manner: The height of the wall was reduced to six feet to eliminate a variance from the zoning board. A demarcation line was shown on the site plan to prove that the proposed improvements are not in the wetlands. The design engineer is researching the Buffer question you raised near a critical environmental area and need for HZCM review. The property survey shows that it is less than ½ an acre eliminating the need to appear at Planning but will need a SWPPP. A tree permit will be obtained if the work impacts the health of the tree. Although I don't recommend this, you can re-FOIL if you think it is still necessary.

If the Building Department makes errors in the determination letters , it welcomes input from the various boards to vet what boards should review. It is our version of checks and balances.

Sincerely

Frank Tavolacci

Building Inspector

On Jun 27, 2022, at 5:50 AM, stuart tiekert <tiekerts@yahoo.com> wrote:

Dear Mr. Tavolacci

I am writing because I see there was an application for 1044 Cove Road South before the BAR last week for "Rear yard regrading and construct walls and staircase."

I have looked at the records provided to the BAR and responses to a number of FOIL request I submitted.

After reviewing the available materials I believe there are questions about why this application was placed on the BAR agenda.

Building Permit Application

Please see the attached Building Permit application for the work I received through FOIL and note that the following defects:

- #2 of the REQUIREMENTS FOR FILING A BUILDING PERMIT states
 "For all construction with an estimated cost of \$20,000 or more two (2) sets of architectural plans STAMPED BY A Certified Architect.....are
 required." AND "All projects that are in front of Any Board Require Require
 Stamped Plans". The plans on the BAR agenda are NOT stamped by a
 Certified Architect.
- The question in #9, "Is this structure with in the flood plain?" **is unanswered**. The application informs the applicant on this question that "If yes, please file a Flood Development Permit". The proposed

structure, according to the Westchester County GIS mapping, IS entirely in the flood plain. I have been informed through FOIL Request #6384 by the Clerk-Treasurer that the Village has **NO record of a Flood Development**

Permit. <u>https://giswww.westchestergov.com/taxmaps/default.aspx?sMun=</u> <u>MamaroneckVillage</u>

- The question in #10 "Is this project with in the tidal wetland or buffer?" is unanswered. According to the NYSDECInfoLocator the entire property appears to be with in the Regulatory Tidal Wetlands Area. <u>https://gisservices.dec.ny.gov/gis/dil/</u>
- The question in #12 "Is there a disturbance of land greater than 1,000 square feet?" is answered "YES". The application informs the applicant that "If yes, please file a SWPPP permit per section 294" I have been informed through FOIL request #6382 by the Clerk-Treasurer that the Village has **no record of a SWPPP** for this property.
- The question in #14 is "Do you require any other board approvals." The question **is unanswered**. The application informs the applicant that "If yes please check which boards you require bellow (sic)". Upon information and belief this application requires a consistency review by the Harbor and Coast Zone Management Commission review.
- Part 2 and 3 of the Short Environmental Assessment Form (EAF) attached to the Building Permit is NOT filled out or signed as required.

It is hard to understand why this application, given how incomplete it is, was even accepted let alone sent to the BAR for approval.

Environmental Review

According to the NYSDECInfoLocator <u>https://gisservices.dec.ny.gov/gis/dil/</u> the proposed work is in a Regulatory Tidal Wetlands Area(RTWA) and adjoins a Critical Environmental Area (CEA). The Environmental Assessment Form (EAF) asks the question "Is the site of the proposed action in, or does it adjoin, a state listed Critical Environmental Area?" However, the applicant has answered "NO" to question #7 on the EAF. That answer appears to be incorrect. I believe its location in the RTWA and adjoining the CEA require a Coastal Assessment Form to be submitted and review by the HCZMC.

The unsigned and unsealed architectural plans carries the following note for the PROPOSED LAWN AREA "PROPOSED GRADE Grade 0'-0" A.F.F. TYP. SLOPE TO DRAIN AS PER CIVIL ENGINEERING DRAWINGS". It is difficult to understand this note given that the common meaning of "A.F.F." is "Above Finished Floor" and that in response to FOIL request #6381 the Clerk-Treasurer has informed me that the Village has **NO record of Civil Engineering plans for this property.** Without Civil Engineering plans it is impossible to determine how the current yard with its 18% slope will be regraded.

Trees

The unsigned and unsealed architectural plans show a 22" "EXIST. TREE TO BE REMOVED". The tree appears to be healthy in the photos provided. The tree does not appear to conflict with any construction elements and appears so it is hard to understand why it is being removed.

If this application was approved by the BAR but is **lacking** the required **certified architectural plans**, **civil engineering plans**, **Flood Development Permit**, **Coastal Assessment Form** and **consistency review by the HCZMC** I urge you to withhold issuing a building permit until all defects have been cured.

Sincerely,

Stuart Tiekert

<u>Attachment 4</u> <u>629 The Fairway regarding replacement trees</u>

Hi Beverley,

Just following up, apologies for the late response.

Would to chat when you can, ideally, we would plant 2-3 trees in the front lawn. We really like the flowering Cherries and/or dogwoods.

Again, happy to chat, when you can.

Best, Sean

Beverley Sherrid Mon 5/16/2022 3:12 PM Hi Sean,

I drove by your house today, sorry it took so long. There will be several more chances for us to talk about what you want & need, we won't be planting until next fall and I always make several trips to the sites.

I saw the stump. It must have been a spectacular tree. I will try to have it ground out before we plant in the fall. Your only wires are near that corner, we would have to put a small (at maturity) tree if we use the same location. On the other hand, you have great space for another large tree along the rest of the Right of Way. We are always looking for large tree opportunities.

I will be in touch in the summer and you can give me your thoughts about location, size, and, within the Village constraints, species. We really do want people to like their trees.

Beverley

sean reilly <sereilly@hotmail.com> Sat 5/7/2022 10:38 AM Hi Beverly,

Thanks for the email.

When you have had chance to stop by the property and identify any potential constraints please let us know. We would like the opportunity to have some input to the extent possible.

Please note the stump has not been removed yet.

Best,

Sean

Hi Sean,

I am co-chair of the Village Tree Committee. We will be planting more trees in the fall and I will add your address to our list of requests. In the meantime, I'll take a look at your property to see whether it is suitable for a tall (at maturity) or small tree. Constraints might include ConEd overhead wires, the size of the Right of Way planting strip, etc. We try to plant native trees as much as possible although it's not an exclusive rule. We generally identify several tall and several small species each time we plant. I can go over the possibilities with you when we have that list.

Has the stump of the old tree been removed yet?

Thanks for getting in touch. If you have any questions, please use my <u>bsherrid@vomny.net</u> address.

<u>Attachment 5</u> <u>1505 Stoneybrook regarding dispute about permit and replanting requirement</u>

Dear Mr.Barberio,

In response to your email of July 6, 2022 we would like to inform you that we want the diseased dangerous tree taken down as soon as possible to help ensure the health, safety and wellbeing of our family who lives there and also that of neighbors and friends. It includes protecting the house and property and that of any surrounding properties which could be affected if the tree or branches were to fall. In addition, as the tree continues to deteroriate the dangers involved in cutting it down continue to escalate making it more difficult and dangerous and expensive.

We would like to know what "full compliance with the prior approval means before the application is considered." see below

We are asking the Board of Trustees to consider revising (changing, amending, etc) the Tree Law (as it applies to trees on private property) requirements involved in having to buy, plant and maintain trees as a consequence for removing dangerous trees. WE BELIEVE THIS IS WRONG! In addition much of our land is somewhat less than arable -- extremely rocky for planting desirable trees. Deer are everywhere...they not only eat new tree stock but they also rub their antlers which can destroy or damage the trees. We believe the Tree Committee has good

intentions but do not agree with the portion as described above dealing with trees on private property.

Thank you for your consideration. Carol & Henry Miller

<u>Attachment 6</u> 822 The Parkway Thank You

Hi Jeff and Jerry,

I'm sure you don't get thanked often enough. Here's the email I just received from Stephanie Laffont, the resident at <u>822 The Parkway</u>, where a nearly dead tree was just taken down.

In addition to this email, her husband ran out of the house while I was walking by and thanked me over and over. He said the guys were very professional and careful and completely protected the small oak growing nearby. A small oak that is going to be a magnificent street tree in a few years.

Thank you! Beverley

Beverley Sherrid Mon 7/11/2022 11:54 AM Hi Stephanie,

Thanks for letting me know! Joe came out and said the same while I was walking a little while ago. We often don't get positive feedback so this feels really good. I'm going to share your email with the Parks Dept. guys, the REALLY never hear the good things.

And I am so glad you are planting and tending your trees. I did a whole presentation about how much we need people to care for the trees on the rown property.

Enjoy the summer. I remember you're going away in August, have fun! Beverley

Stephanie Laffont <slaffont@icloud.com> Mon 7/11/2022 9:38 AM Dear Beverly, Really great News! The dead tree in front of our house at 822 The Parkway has been removed. We were so glad to see it responsibly taken down. Now it is no longer an accident waiting to happen. We are sad it didn't make it but we will do our utmost to cherish the trees that are alive. We have planted 4 trees on our property in the short 3 years we have lived here. What I am the most proud of is : the magnolia Grandiflora in our back yard was very unhealthy when we moved in. Now its doing really well and its all because my husband Joe took care of it, fed it, watered it, and rinsed it every day.

I hope to meet you in person someday.

For all the work you did to get the dead pear removed, I thank you from the bottom of my heart. Have a great rest of your summer,

Stephanie Laffont Urla

<u>Attachment 7</u> <u>Mulch Maintenance on ROW Trees</u>

Hi Jerry,

I have a couple of questions about 4 trees near 346 Richbell Road that have mulch piled as high as 8" up against the trunks.

- Who planted these trees?
- Who can properly distribute the mulch so that it is not touching the tree trunks?

Best, Gail

.....

Hi good morning

Village planted the four trees 2 years ago, and the landscapers who take care of the building on rich bell put mulch there.

We will make it right this week

Thanks Jeff



<u>Attachment 8</u> <u>Orienta & Sylvan, Dead & Leaning Tree</u>



<u>Attachment 9</u> <u>430 Orienta Pine Trees for Assessment</u>


Hi Jerry,

I received an email from Alice Marvillet regarding a dead pine at Orienta Avenue and Sylvan Lane. I went there this morning and found a white maple that is dead above the ground, but is valiantly pushing up sprouts from its roots. It is between the walkway and the road on Orienta Avenue just across from Sylvan Lane. It should be removed. I will send a separate email with a photo of that dead tree.

I also saw a pine tree on the ROW in the lawn of 430 Orienta Avenue. It has few needles, is bunched together with some weedy trees, and they are all leaning over the service road at the the intersect by Sylvan Avenue. Photo below. Can you please assess this clump of trees for safety?

Thanks so much.

Best, Gail



<u>Attachment 10</u> <u>935 The Parkway, Sudden Death</u>

From: Beverley <<u>bsherrid@optonline.net</u>> Subject: 935 the parkway Date: July 11, 2022 at 11:09:44 AM EDT To: Jeff Ahne <<u>jahne@vomny.org</u>>, Jerry Barberio <<u>jbarberio@vomny.org</u>> Cc: Gail Koller <<u>GKoller@vomny.net</u>>, <u>bsherrid@vomny.org</u>

As you can see, this tree (maple?) leafed out beautifully this spring. It seems to have died suddenly a few weeks ago.

Would you confirm that it's really dead, not just some strange one-time leaf problem, please? If dead, please add to removal list.

Thank you Beverley



<u>Attachment 11</u> <u>511 Prospect, treatment for ROW tree</u>

Can the VOM fertilize and out a gator on it?

Gail Jerry Barberio Mon 7/11/2022 10:41 AM Pear rust. It's a callery pear tree. It's not fatal. A bit of good fertilizer and extra water will help it clean up.

Thank you,

Jerry Barberio Village Manager Village of Mamaroneck

On Jul 8, 2022, at 7:55 PM, Gail Koller <gail.koller18@gmail.com> wrote:

I think someone put tape on these branches thinking it would stop the spread of infection. See photo. I'll send another photo separately.

Gail

Attachment 12

Tree Removals

<u>Address</u>	<u>Street</u>	<u>Approved</u>	<u>Denied</u>	VOM	Date
<u>April</u>					
412	N. Barry	Х			4/19/2022 dying
412	N. Barry		х		4/19/2022 not hazardous
818	Walton		X		4/20/2022 black cherry, resubmitted wi/ report
555	Alda	Х			4/20/2022 storm damage, fallen
331	Stanley			ROW	4/20/2022 storm damage
102	Fairway Green				4/11/2022 violation
536	Orenta	Х		ROW	4/6/2022 hazardous, replace with 2 trees
539	Fairview	Х			4/6/2022 replace BROW
1505	Stoneybrook	10	1		4/5/2022 hazardous
1505	Stoneybrook		Х		4/5/2022 hazardous
834	Walton	Х			4/5/2022 lighening, cracks
1	Pirate's Cove	3			4/5/2022 hazardous
1460	Nelson		Х		4/5/2022
739	Bleecker			ROW	4/1/2022 prune 5, remove 3 (photos)
155	Heathcote			private	3/31/2022 hazardous
102	Fairway Green				
1505	Harrison Ave	2		private	1 close to house, 1 decayed
1505	Harrison Ave				
525	Stanley	Х		private	3/2/2022 decayed; hazardous
346	Mamaroneck Ave			ROW	4/26/2020 hazardous
<u>Maγ</u>					
346	Florence			private	4/29/2022 refuses to get permit
411	Beach			ROW	5/9/2022
	Lester & Howard	5		ROW	5/10/2022
	Waverly @ Fennimore			ROW	dead tree in tree well


155	Heathcote		Х			5/12/2022	
535	Claflin				ROW	5/16/2022	
832	The Parkway		Х			5/17/2022	tree damaged by initial attempt
							to remove without a permit
818	Walton	Х				5/24/2022	
1402	Franklin				ROW	5/3/2-22	requested
405	Fourth				ROW	5/23/2022	needs pruning
<u>June</u>							
	Top of the Ridge redevelop.				private	6/1/2022	permit? (resident question)
1417	Stoneybrook				ROW	5/21/2022	healthy, not removed
430	Claflin		Х		private	6/2/2022	tree should be pruned
166	Maple				ROW		
400	Orienta				ROW		roots affecting sidewalk
822	The Parkway				ROW		needs inspection
127-139	Highview				ROW		dead tree
	Bud Walker Park				park	6/13/2022	removed fallen tree
1040	Nautilus Lane				NA		PB site plan pre-dates tree law
July							
822	The Parkway				ROW	7/11/2022	dying, hazardous
925	Lester				ROW	6/23/2022	diebck, hazardous
	Orienta @ Sylvan				ROW		Leaning
740	The Parkway				ROW		dead; old removal marking
935	The Parkway				ROW		sudden death
131	Highview				ROW	7/12/2022	dying, hazardous, wires
1417	Stoneybrook				ROW	7/12/2022	hazardous
	Warren Ave Park				park	7/12/2022	4+ dead
1040	Nautilus					7/13/2022	appeal
1251	Flagler		1	4		7/12/2022	

Attachment 13 515 Prospect, Tree Topped

Hi Jerry,

This could have been a tall tree. There are no wires above it. Leader and branches have been cut. Can a violation be issued if no one was observed doing the cutting?

Best, Gail



Attachment 14 1040 Nautilus Permit Appeal

Excellent thank you!!

On Jul 13, 2022, at 11:27 AM, Jerry Barberio <jbarberio@vomny.org> wrote:

Hi Michael,

Yes, thanks I did. I have copied Beverley Sherrid who assembles the agendas for the Tree Committee monthly. She is also the Co-Chair.

JB **Jerry Barberio** *Village Manager*

From: Michael Krafft <mkrafft01@gmail.com> Sent: Tuesday, July 12, 2022 5:18 PM To: Jerry Barberio <jbarberio@vomny.org> Subject: Re: 1040 Nautilus

Hi Jerry -

Hope you had a nice vacation.

Is there any way to confirm whether my tree removal appeal will definitely be on the agenda for the next meeting? I presume so but didnt hear back from TreeCom so just wanted to check.

Thank you! Michael Krafft 1040 Nautilus

On Tue, Jun 28, 2022 at 6:25 AM Michael Krafft <<u>mkrafft01@gmail.com</u>> wrote: Hi Jerry and the TreeCom -

Hope everyone is well, for those that don't know me my name is Michael Krafft and I am the new owner at 1040 Nautilus.

With respect to this email thread that Jerry initiated last week based on our request to remove two unsafe trees on my property, please find attached my appeal.

Please let me know if you have any questions or if it would be helpful for me or my wife to attend any live meetings.

Thank you! Michael See enclosed

On Thu, Jun 23, 2022 at 9:02 PM Jerry Barberio <<u>jbarberio@vomny.org</u>> wrote: 318-8 (H) Any applicant who has been denied a tree removal permit may appeal to the Village Manager or the Village Manager's designee. The appeal must be submitted in writing to the Village Manager or the Village Manager's designee within 30 days of the determination. In determining an appeal, the Village Manager or the Village Manager's designee may consult a certified arborist selected by the Village Manager or the Village Manager's designee and paid for by the property owner.

Dear TC,

Mr. Krafft from 1040 Nautilus was denied a tree removal permit on June 15, 2022. The appeal process calls for the property owner to appeal to me or my designee. If they appeal in writing, I will designate the Tree Committee who are members of this Village government not appointed by me and hopefully discuss at your next tree committee meeting is July 28, 2022.

To date, I have receive two phone calls from him and one email (below), but as we can see the appeal must be in writing. I spoke to him today and I wanted to send this email to help frame the discussion.

Thanks, JB

Hi Jerry -

Thanks for getting back to me. I have a couple questions regarding this ruling and process, would you mind giving me a call today please? We are headed out of the country for a couple weeks so if there is a chance of calling today I'd really appreciate it. 617-515-9085

Thank you Michael Krafft

Attachment 15 705 The Parkway, Removal Without Permit

Thank you. No tree permit. BD is copied.

Jerry Barberio Village Manager Village of Mamaroneck

> On Jul 11, 2022, at 3:05 PM, Courtney Wong <cwong@vomny.org> wrote:

> We don't have anything for 705 The Parkway.

On Jul 11, 2022, at 2:04 PM, Beverley Sherrid <BSherrid@vomny.net> wrote:

>

> Jerry,

> I am assuming they didn't have a permit because I don't recall seeing one from you. They've already ground out the stump, but the photo with Mark's glasses (6" wide) should give you a way to estimate the size.

> Thanks.

> Beverley

Attachment 16 Spotted Lantern Fly In VOM

Hi all,

The SLF trap in Columbus park has not yielded any yet, but it gets worse:

Kyle Troy, Village Naturalist, contacted the office of **NYS Department of Agriculture and Markets | Division of Plant Industry** because of the photo above from 540 Munro:

Kyle Troy Sun 7/10/2022 12:17 PM To:

- Formichelli, Michael (AGRICULTURE) < Michael.Formichelli@agriculture.ny.gov>;
- Jerry Barberio;
- Jeff Ahne


Hi Michael, my name is Kyle Troy and I run the Marine Education Center in Mamaroneck. I was on the email from earlier this year about the traps in Columbus Park. I have a siting at 540 Munro Avenue, Mamaroneck that was brought to my attention today. I have a picture If you need it. Just thought id let you know. Thank you.

Kyle Troy Director/Naturalist Marine Education Center

Attachment 17 Heritage Tree Candidates

Please see attached photo of one of two magnificent London Planes.

Best*,* Gail



Tree Permit Application

Address 1040 Nautilus Lane

Applicant <u>Michael Krafft</u>

Contact # 617-515-9085

Staff Instructions

Village Manager Review Needed: <u>yes/no</u>

Contact With Applicant Needed: yes/no

Village Manager Site Visit Needed: <u>yes/no</u>

<u>Notes</u>

Site Visit Completed: _____

Date:_____

Permit Status: Approved / Denied

RECEIVED

JUN 0 7 2022

VILLAGE OF MAMARONECK BUILDING DEPARTMENT



APPLICATION FOR TREE REMOVAL PERMIT

For activities in accordance with Village Code- Chapter 318

As per Village Code §318 a property owner may remove a tree on non-public property as of right, provided that:

• The tree is removed under an actual or ongoing emergency when such tree removal is necessary for the protection and preservation of life or property, including adjoining parcels. The property owner shall give notice of said removal to the Village as soon as practical.

Section: O Block: 112 A Lot: 4	Application Date: 6/6/2022
Property Owner: Name: Michael Krafft	Address: 1040 Nautilys Lene, Mank NY 10543
City: Manorone de State: No	Zip Code: 10543
Phone. 617 515 9085	Email: mkraff+ 010 gmail. com
15A NY-0245A	
Tree Contractor: Name: Everyreen Arborists Inc.	Address: 327 Northrop Ave
City: Moncroneck State:	NY Zip Code: 10543
Phone: 914 698 0707Email:	ear borists Gaol. com
	tree(s) that straddle a property line, the signature from the og the application for tree removal(s) shall be included below.
Adjacent /Affected Property Owner Signature:	Date:
Address:	Phone
ISA Arborist: Name:Ad	iress:
City:State:	Zip Code:
Phone:Email:	
Description of Project: lemoral of one maple	and one gum tree

Any land use board determinations in the past 3 years that included an approved landscaping plan or tree preservation plan?

X Yes/No Date of Determination: 1/27/2021 -

Replacement trees shall be native to the northeast United States, of a genus and species expected to grow to maturity at a similar size to the removed tree. Trees known to be invasive species are excluded for use as replacement trees. Replacement trees shall be selected by the property owner from the Village's list of recommended native trees.

Is the proposed tree removal activity located within a freshwater wetland-controlled area? Yes /

APPLICATION FOR TREE REMOVAL PERMIT—page 2

For activities in accordance with Village Code—Chapter 318

PERMIT #			_
DATE:	6	6	2022

Property Address: 1040 Noutrly Lane

PROPOSED TREE(S) FOR REMOVAL:

Tree #	Botanical or Common Name	DBH (Diameter@ Breast Ht.)	Reason for Removal	Village Comments
	Gum	20"	Safety	
	Red Maple	18", 24"	Safety Safety	
Color phot	tos attached illustrating th	e existing conditions o	f the tree(s). Yes	X No

Additional pages attached including supporting documentation prepared by a tree expert that may provide assessment indicating the condition of dead, dying, diseased or hazardous tree(s). X Yes No

For lots less than 14,500 sf	
DBH of tree removed (inches)	Replanting requirement
Under 8 inches	No replanting necessary
8 inches or greater	One 2 to 2 1/2 inch DBH tree
For lots 14,500 sf and above:	
Under 8 inches	No replanting necessary
8 to 12 inches	One 2 to 2 1/2 inch DBH tree
13 to 25 inches	Two 2 to 2 1/2 inch DBH trees
26 inches or greater	Three 2 to 2 1/2 inch DBH trees

dress/Tree loca							Date 06-01	-22	4		Tir	ne <u>1:00pm</u>	-5	2
	tion 1040 Nautilus	Lane			L 1 40 ⁿ		Hojeht 60	ree no		Crow	vn cn	_ sneet <u>'</u> ead dia 30	or)'	
ee species Red M	laple			d	bh 18	a 1 Year	Height 00	aleuco	d Vi	sual	vii shi			
sessor(s) Chris N	eal				ime nam	e	IC	iois use	u <u></u>					
		100		Targe	et Assess	ment			1				1	-
										get zoi		Occupancy	L.	
Target number			Target descri	iption				T-score suithin	drip line	Target within 1 x H1	Target within 1.5 x Ht.	rate 1-rare 2 - occasional 3 - frequent 4 - constant	Practical to move target?	Restriction
1			House	3					~			3	N	
2			Wires	3					~			4	N	
3			Street	t					~			2	N	
4														
					ite Factor							Dell'altres	8. Å.,	
tony of failures	/ultiple branch an	d crown c	over last yea	ar			Topog	raphy F	lat] Slop	e🛛 _	%	Aspec	t
or Low 🗆 Nor sts ecies failure prof	mal 🔳 High 🗆 ile Branches 🔳 Ti	Foliage	e None (sea	cribe <u>Red</u>	Abioti Maple ha	ic as soft woo	id	- <u>-</u> 70						
	otected 🛛 Partial				oad Fact	ors							1.0.1	
			Defects and			anches -								
Dead twigs/b Broken/Hang	eranches 🗋 ers Number ed branches 🔳	R <u>83 %</u> % overall	Max. dia		Cracks							Lightning d	amage	
Pruning histo Crown clean Reduced	ed 🛛 Thinne		Lion-tailed		Weak atta Previous I Dead/Mis Conks D	ant Unb achments E branch failu ssing bark E	through res <u>mu</u> Canker: Heart	odomir out Itiple s/Galls/E wood de	Burls	:e 	Cavity Simila Sapw	Include /Nest hole _ ar branches p ood damage	ed bark % c present e/decay	irc.
Pruning histo Crown clean Reduced Flush cuts	ed 🛛 Thinne		Lion-tailed		Weak atta Previous I Dead/Mis Conks D Response	ant Unb achments b branch failu ssing bark D growth —	alanced c <u>through</u> res <u>m</u> m Canker Heart	odomir out Itiple s/Galls/E wood do	anc Burls ecay		Cavity Simila Sapw	Include /Nest hole _ ar branches p ood damage	ed bark % c present e/decay	□ irc. □
Pruning histo Crown clean Reduced Flush cuts Main concer	ed I Thinne I Topped Other_ n(s) Unbalanced	Red Mapl	Lion-tailed	ry of failu	Weak atta Previous I Dead/Mis Conks Response re - hazar	ant Unb Achments Achments Ac	alanced c through res I mu Canker Heart	odomir out Itiple s/Galls/I wood de	Burls Becay		Cavity Simila Sapw	Include /Nest hole _ ar branches p ood damage	ed bark % c present e/decay	
Pruning histo Crown clean Reduced Flush cuts Main concer	ed Thinne Topped Other_ n(s) Unbalanced ect N/A failure Improba	d D Red Mapl N ble D Po	Lion-tailed	ry of failu	Weak atta Previous I Dead/Mis Conks Response re - hazar	ant Unb Achments Achments Ac	alanced c through res m mu Canker: Heart	odomir out Itiple s/Galls/f wood de	Burls		Cavity Simila Sapw	Include /Nest hole _ ar branches p ood damage	ed bark % c present e/decay	
Pruning histo Crown clean Reduced Flush cuts Main concer Load on def Likelihood o Dead/Missin Codominant Sapwood dai Lightning dan Cavity/Nest I Lean°	ed Thinne Topped Other_ other_ n(s) Unbalanced ect N/A failure ImprobaTru g bark	Red Mapl Red Mapl M ble Pa Pa nken Abnorma ncluded ba nkers/Galls d decay D Depth	Lion-tailec	ry of failu Moderate Probable cracks ap ooze a hrooms ap or taper a	Weak atta Previous I Dead/Mis Conks Response re - hazar I Signi I I I I I	ant Unb achments branch failu sing bark rdous ficant inent Dead Collar bu Dead Cracks Root pla	i through res i mu Canker: Heart Heart I Canker: G Canke	odomir out Itiple s/Galls/f wood de sisible Decay Cavity maged	Burls Burls ecay D noot: So	epth% c	Cavity Simila Sapw ot C Conks Sirc. Distance	Include /Nest hole ar branches p ood damage oliar Stem p S/Mushroon e from trun	ed bark % c present e/decay girdling ns 🗆	

											l	ikeli	ihoo	d				_					
imber				a	number			Failu	ıre			Imp	act			ure 8			Cor	iseq	uen	ces	Risk
Condition number	Tree part	Conditions of concern	Part size	Fall distance	Target nun	Target protection	Improbable	Possible	Probable	Imminent	Very low	Low	Medium	High	Unlikely	Somewhat	Likely	Very likely	Negligible	Minor	Significant	Severe	rating of part (from Matrix 2)
	Crown	Codominant Failure	L	<10'	1,2,3	None	O	0	\odot	Ο	0	O	O	\odot	O	O	$oldsymbol{O}$	0	Ο	0	O	\mathbf{O}	High
1							O	0	O	0	0	O	O	0	0	O	0	0	O	Ο	Ο	Ο	
							Õ	Ō	O	O	0	O	0	0	0	0	0	0	0	0	0	0	
-							Ŏ	Õ	Ō	Ō	Ō	Ō	O	O	0	O	O	0	0	O	0	0	
2	-						ŏ	ŏ	Õ	Õ	Ō	Õ	Õ	O	Ō	0	0	0	O	O	0	0	
				1000	-		ŏ	Õ	ŏ	Õ	Ŏ	Õ	Õ	Õ	Ō	Õ	Õ	Õ	O	Ô	Ô	O	250
					-		ŏ	ŏ	Ň	ŏ	Ŏ	Õ	Õ	Õ	Ō	Õ	Õ	Ō	O	Õ	O	Ō	
3							ŏ	ň	ň	ň	ŏ	ñ	õ	õ	ŏ	õ	Õ	Õ	Ō	Ô	0	0	
Ĩ					1.5910		K	K	K	ň	ŏ	ŏ	ň	ŏ	ŏ	ŏ	õ	õ	ŏ	ŏ	Õ	Õ	
_			-				K	K	K	K	K	ŏ	ŏ	ŏ	K	K	ň	ň	ŏ	ň	ŏ	ŏ	
4				1			K	K	K	K	K	K	K	ň	K	K	K	K	ŏ	ň	ň	ñ	
4							K	K	K	K	K	K	K	K	K	K	K	K	K	K	ă	ň	

Matrix I. Likelihood matrix.

Likelihood		Likelihood o	of Impacting Targe	t
of Failure	Very low	Low	Medium	High
Imminent	Unlikely	Somewhat likely	Likely	Very likely
Probable	Unlikely	Unlikely	Somewhat likely	Likely
Possible	Unlikely	Unlikely	Unlikely	Somewhat likely
Improbable	Unlikely	Unlikely	Unlikely	Unlikely

Matrix 2. Risk rating matrix.


Mitigation options Removal

Overall tree risk rating

Overall residual risk

Likelihood of		Consequen	ces of Failure	
Failure & Impact	Negligible	Minor	Significant	Severe
Very likely	Low	Moderate	High	Extreme
Likely	Low	Moderate	High	High
Somewhat likely	Low	Low	Moderate	Moderate
Unlikely	Low	Low	Low	Low

Notes, explanations, descriptions Red Maple high potential for failure



Low 🗖 Moderate 🗖 High 🔳 Extreme 🗖

Low 📕 Moderate 🖾 High 🖾 Extreme 🗆

inerit is	raft						Date _	T			Ur	ne <u>1.00pm</u>		F 2
ddress	raft /Tree location <u>1040 Naut</u> cies <u>Gum</u>	ilus Lane					Hoight	 70'	10. 2	Crow	un chi	_ Sheet _	.0'	-
ee spe	cies Gum (s) Chris Neal				abn <u>20</u> Timo fram	oo 1 Year	Height	Tools	sed V	isual	vii spi	eau uia		
sessor	(s) Chins Near							- 10013 0	seu					
	and the second second			lar	get Assess	sment	- 1 A		Ta	rget zoi	20		T	T
- 1										-		Occupancy	1.2	
number									lithir	Ľ H	ţ;	rate 1-rare	al to	Restriction
			Target de	escription					Target within drip line	Tang hin :	Target within 1.5 x Ht.	2 – occasiona 3 – frequent		stric
									Targ	wit	Targ	4 – constant	L L L	Re
1			Но	use				l.	~			3	N	
2			Wi	ires					~			4	N	
3			Str	reet					V			2	N	
4														1
- 1	Contraction of the second				Site Facto	ors			341 - F					2.4
	f failures Multiple branch	es over la	st vear				Тор	ography	/ Flat	Slop	eП	%	Aspec	ct
char	iges None 🔳 Grade chang	e∏ Site d												
cnar	litions Limited volume	Saturated			ted ∏ Pave	ement over	roots 🗆	8	% Des	cribe				
	g wind direction <u>SW</u>	Common	weather St	trong winds		Snow 🗆 He	eavv rai	n 🛛 De	scribe	High	winds	along coa	nst	
vaniii	B white direction	common	weather of	Tree Heal	Ith and Sp	pecies Profi	ile						n.v.L	
	ow 🗖 Normal 🔳 High 🛙		age None (seasonal)	None	e (dead)	Norma	al 95	% (hloro	tic 5	_% N	ecrotic	
ctc					ADIOT	, IC								
ecies f	ailure profile Branches	Trunk 🗆	Roots 🗖 🛛	escribe Gu	m has soft	t wood with	history	of failu	res					_
					Load Fact	tors				6.24	1.141	1.1.1.2	111	1
nd ov	posure Protected Part	ial∏ Full	□ Wind fu	nneling 🗆				Relativ	e crov	vn size	sma	all 🛛 Med	um 🔳	Larg
wn d	ensity Sparse Normal										_			
		Dense L	Interior	r branches	Few D No	ormal 🔳 Dei	nse 🗖	Vines/N	Aistlet	oe/M	oss 🗆			_
ecent o	r planned change in load	Dense L	lnterio	r branches	Few 🗆 No	ormal 📕 Dei	nse 🗖	Vines/N	Aistlet	oe/M	oss 🗆			
	r planned change in load	factors		r branches	Few 🗆 No	ormal 🔳 Dei	nse 🗆	Vines/N	Aistlet	oe/Me	oss 🗆			1
	r planned change in load	factors	e Defects a	r branches nd Conditi	Few D No	ting the Lik	nse 🗆	Vines/N	Aistlet	oe/Me		3 î. s		
_	r planned change in load	factors Tree	e Defects a	nd Conditi — Crow	Few No ons Affect	ting the Lik	nse 🗆	Vines/N	Aistlet ure	oe/Me			3.43	
Ur	r planned change in load r	factors Tree LCR 78	e Defects a	nd Conditi — Crow	Few No ons Affect n and Bu Cracks	ting the Lik ranches	nse 🗆	Vines/N	ure	oe/Me		Lightning c	amage	
Ur De	r planned change in load in balanced crown	factors Tree LCR 78 % overal	e Defects a % II Max. dia.	nd Conditi — Crow	Few No ons Affect n and Bu Cracks C Codomina	ting the Lik ranches -	nse 🗆	Vines/N d of Fail d codon	ure ninanc	e		Lightning c	amage ed bark	
Ur De Br	r planned change in load balanced crown ead twigs/branches oken/Hangers Number	factors Tree LCR 78 % overal	e Defects a % II Max. dia.	nd Conditi — Crow	Few No ons Affect n and Bu Cracks C Codomina Weak atta	ting the Lik ranches - I ant <u>Unb</u> achments	elihoo ealance	d of Fail d codon	ure ninanc	e	Cavity/	Lightning c Includ /Nest hole	lamage ed bark % c	
Ur De Bri	r planned change in load balanced crown ad twigs/branches oken/Hangers Number _ rer-extended branches	factors Tree LCR 78 % overal	e Defects a % II Max. dia.	nd Conditi — Crow	Few No ons Affect n and Bu Cracks C Codomina Weak atta Previous	ting the Lik ranches - I ant II unb achments III branch failu	elihoo elance throu res	d of Fail d codon ghout multiple	ure ninanc	e	Cavity/ Simila	Lightning c Includ /Nest hole _ r branches	amage ed bark % c present	
Ur De Br Ov Pr	r planned change in load balanced crown ad twigs/branches oken/Hangers Number_ ver-extended branches uning history	factors Tree LCR 78 % overal	Defects a _% II Max. dia. Max. dia.	nd Conditi — Crow	Few No ons Affect n and Bu Cracks C Codomina Weak atta Previous	ting the Lik ranches - I ant <u>Unb</u> achments	elihoo elance throu res	d of Fail d codon ghout multiple	ure ninanc	e	Cavity/ Simila	Lightning c Includ /Nest hole _ r branches	amage ed bark % c present	
Ur De Bra Ov Pr Cra	r planned change in load in balanced crown ead twigs/branches 	factors Tree LCR 78 % overal	Defects a _% II Max. dia. Max. dia. Raised	nd Conditi — Crow	Few No ons Affect n and Bu Cracks C Codomina Weak atta Previous	ting the Lik ranches - I ant II branch failu ssing bark [elihoo ealance throu res	d of Fail d codon ghout multiple cers/Gall	ninanc s/Burls	e	Cavity/ Simila Sapwo	Lightning c Includ /Nest hole _ r branches	amage ed bark % c present e/decay	
Ur De Br Ov Pr Cr Re	r planned change in load in balanced crown ead twigs/branches 	factors Tree LCR 78 % overal	Defects a _% II Max. dia. Max. dia. Raised	nd Conditi — Crow	Few No ons Affect n and Bi Cracks C Codomina Weak atta Previous D Dead/Mis Conks C	ting the Lik ranches - I ant II branch failu ssing bark [elihoo ealance throu res 1 Canl Hea	d of Fail d codon ghout multiple cers/Galls	ninanc s/Burls decay	e	Cavity/ Simila Sapwo	Lightning c Includ /Nest hole _ r branches pod damag	amage ed bark % c present e/decay	
Ur De Br Ov Pr Cr Re Flu	r planned change in load in balanced crown ead twigs/branches oken/Hangers Number ver-extended branches uning history own cleaned thire duced D Thire duced D Thire duceduced D Thire duceduceduceduceduceduceduceduceduceduce	factors Tree LCR 78 % overal nned ped er	e Defects a _% II Max. dia. Max. dia. Raised Lion-tai	iled	Few No ons Affect n and Bu Cracks C Codomina Weak atta Previous I Dead/Mis Conks C Response	ting the Lik ranches - ant Unb achments branch failu ssing bark egrowth	elihoo ealance throu res 1 Canl Hea	d of Fail d codon ghout multiple cers/Galls	ninanc s/Burls decay	e	Cavity/ Simila Sapwo	Lightning c Includ /Nest hole _ r branches pod damag	amage ed bark % c present e/decay	
Ur De Br Ov Pr Cr Re Flu	r planned change in load in balanced crown ■ ead twigs/branches □ oken/Hangers Number_ ver-extended branches ■ uning history own cleaned □ Thir educed □ Top ush cuts □ Oth ain concern(s) <u>Unbalance</u>	factors Tree LCR 78 % overal nned [] ped [] er ed Gum tree	e Defects a _% II Max. dia. Max. dia. Raised Lion-tai	nd Conditi Crow	Few No ons Affect n and Bu Cracks C Codomina Weak atta Previous D Dead/Mis Conks C Response re - hazard	ting the Lik ranches - I achments II branch failu ssing bark II e growth dous	elihoo palance throu res	d of Fail d codon ghout multiple ers/Galla	inanc s/Burls decay		Cavity/ Simila Sapwo	Lightning c Includ /Nest hole r branches pood damag	lamage ed bark % c present e/decay	
Ur De Br Ov Pr Cr Re Flu	r planned change in load in balanced crown and twigs/branches and twigs/branches and and twigs/branches and and twigs/branches and	factors Tree LCR 78 % overal mned [] ped [] er ed Gum tree	e Defects a _% II Max. dia. Max. dia. Raised Lion-tai	nd Conditi Crow	Few No ons Affect n and Bu Cracks Codomina Weak atta Previous Dead/Mis Conks Response re - hazard	ting the Lik ranches - I achments II branch failu ssing bark II e growth dous	elihoo palance throu res	d of Fail d codon ghout multiple cers/Galls artwood	Aistlete ure hinance s/Burls decay		Cavity/ Simila Sapwo	Lightning c Includ /Nest hole r branches pood damag	lamage ed bark % c present e/decay	
Ur De Br Ov Pr Cr Re Flu	r planned change in load in balanced crown ■ ead twigs/branches □ oken/Hangers Number _ ver-extended branches ■ uning history own cleaned □ Thir educed □ Top ush cuts □ Oth ain concern(s) <u>Unbalance</u>	factors Tree LCR 78 % overal mned [] ped [] er ed Gum tree	e Defects a _% II Max. dia. Max. dia. Raised Lion-tai	nd Conditi Crow	Few No ons Affect n and Bu Cracks Codomina Weak atta Previous Dead/Mis Conks Response re - hazard	ting the Lik ranches - I achments II branch failu ssing bark II e growth dous	elihoo palance throu res	d of Fail d codon ghout multiple cers/Galls artwood	Aistlete ure hinance s/Burls decay		Cavity/ Simila Sapwo	Lightning c Includ /Nest hole r branches pood damag	lamage ed bark % c present e/decay	
Ur De Br Ov Pr Cr Re Flu	r planned change in load in balanced crown in ead twigs/branches in oken/Hangers Number ver-extended branches in uning history own cleaned in Thir educed in Top ush cuts in Oth ain concern(s) Unbalance rad on defect N/A I kelihood of failure Impresent	factors Tree LCR 78 % overal mned [] ped [] er ed Gum tree	e Defects a _% II Max. dia. Max. dia. Raised Lion-tai ee with histo Possible []	nd Conditi Crow	Few No ons Affect n and Bu Cracks Codomina Weak atta Previous Dead/Mis Conks Response re - hazard	ting the Lik ranches - I achments II branch failu ssing bark II e growth dous	elihoo palance throu res 1	d of Fail d codon ghout multiple ers/Galls artwood	Aistleta ure hinanc s/Burls decay		Cavity/ Simila Sapwo	Lightning c Includ /Nest hole r branches pood damag	lamage ed bark % c present e/decay	
Ur De Br Ov Pr Cr Re Flu M Lo Li	r planned change in load in balanced crown ■ ead twigs/branches □ oken/Hangers Number_ ver-extended branches ■ uning history own cleaned □ Thir educed □ Top ush cuts □ Oth ain concern(s) Unbalance rad on defect N/A I kelihood of failure Impro	factors Tree LCR 78 % overal med [] ped [] er ad Gum tree bable [] Frunk —	e Defects a _% II Max. dia. Max. dia. Raised Lion-tai ee with histo Possible []	iled Dirobable	Few No ons Affect n and Bu Cracks Codomina Weak atta Previous Dead/Mis Conks Response re - hazard e Signir	ting the Lik ranches - I achments II branch failu ssing bark II e growth dous	elihoo ealance throu res	d of Fail d codon ghout multiple ærs/Gall: artwood	Aistleta ure ninanc s/Burls decay s anc		Cavity/ Simila Sapwo	Lightning c Includ /Nest hole r branches bood damag	lamage ed bark % c present e/decay	
Ur De Bri Ov Pr Cr Re Flu M Lo Lil	r planned change in load in balanced crown ■ ead twigs/branches □ oken/Hangers Number_ ver-extended branches ■ uning history own cleaned □ Thir educed □ Top ush cuts □ Oth ain concern(s) Unbalance read on defect N/A I kelihood of failure Impro-	factors Tree LCR 78 % overal med [] ped [] er ad Gum tree bable [] Frunk —	e Defects a% II Max. dia. Max. dia. Raised Lion-tai ee with histo Minor Possible Possible mal bark tex	nd Conditi Crown iled ind Conditi Crown iled nory of failur Moderate Probable ture/color [Few No ons Affect n and Bu Cracks Codomina Weak atta Previous Dead/Mis Conks Response e - hazard Immi	ting the Lik ranches - ant Unb achments branch failu ssing bark e growth dous	ried/No	d of Fail d codon ghout multiple cers/Galls artwood	Alistleta ure hinanc s/Burls decay s anc	e B B C C C C C C C C C C C C C	Cavity/ Simila Sapwo	Lightning c Includ /Nest hole r branches bood damag	lamage ed bark % c present e/decay	
Ur De Br Ov Pr Cr Re Flu Lil De Co	r planned change in load in balanced crown in ead twigs/branches in	factors Tree LCR 78 % overal med [] ped [] er ad Gum tree bable [] Frunk — Abnorr Included	e Defects a % I Max. dia. Max. dia. Raised Lion-tai ee with histo Minor Possible mal bark text bark	nd Conditi Crown iled moderate Probable ture/color E Cracks E	Few No ons Affect n and Bi Cracks Codomina Weak atta Previous Dead/Mis Conks Response re - hazard Immi	ting the Lik ranches - ant Unb achments branch failu ssing bark dous ificant collar bu	ried/Not	d of Fail d of Fail d codon ghout multiple cers/Galls artwood - Root t visible Decay	Aistleta ure hinanco s/Burls decay decay	e e l l l e e t Roc epth_	Cavity/ Simila Sapwo	Lightning c Includ /Nest hole r branches bood damage bollar Stem	lamage ed bark % c present e/decay	
Ur De Br Ov Pr Cr Re Flu M Lo Lo Co Sa	r planned change in load in balanced crown and twigs/branches and twig	factors Tree LCR 78 % overal med [] ped [] er ad Gum tree babable [] Frunk — Abnorr Included Cankers/Ga	e Defects a _% II Max. dia. Max. dia. Raised Lion-tai ee with histo Minor Possible mal bark text bark IIII	r branches nd Conditi Crown iled iled moderate Probable ture/color E Cracks E Sap ooze E	Few No ons Affect n and B Cracks Codomina Weak atta Previous Dead/Mis Conks Response re - hazard Immi	ting the Lik ranches - ant Unb achments I branch failu ssing bark e growth dous ificant I collar bu Dead I Ooze I	ried/Not	d of Fail d codon ghout multiple cers/Galls artwood - Root t visible Decay Cavity	Alistleta ure hinanc s/Burls decay decay	e l Roc epth% ci	Cavity/ Simila Sapwo	Lightning c Includ /Nest hole r branches bood damage bliar Stem /Mushroor	lamage ed bark % c present e/decay girdling ns 🗆	
Ur De Br Ov Pr Cr Re Flu M Lo Lo Co Sa Lig	r planned change in load in balanced crown in ead twigs/branches inoken/Hangers Number ver-extended branches in uning history own cleaned in Thir educed in Top ush cuts in Oth ain concern(s) <u>Unbalance</u> ad on defect N/A in kelihood of failure Impre- ead/Missing bark in dominant stems in pwood damage/decay in thtning damage in Heartwood	factors Tree LCR 78 % overal med □ ped □ er ad Gum tree bable □ Frunk — Abnorr Included Cankers/Ga ood decay [e Defects a % I Max. dia. Max. dia. Raised Lion-tai ee with histe Minor Possible Minor hal bark text bark I Conks/M	r branches nd Conditi Crow iled frobable ture/color E Cracks E Sap ooze E ushrooms E	Few No ons Affect n and Bi Cracks Codomina Weak atta Previous Dead/Mis Conks Response re - hazard I Immi	ting the Like ranches - l aant Unb achments I branch failu ssing bark I branch failu ssing bark I dous ificant I Collar bu Dead I Ooze I Cracks I	ried/Noc	d of Fail d codon ghout multiple ærs/Galk artwood - Root t visible Decay Cavity Damage	Alistleta ure hinanco s/Burls decay s anco s anco d roots	ee/Ma	Cavity/ Simila Sapwo Sapwo Conks, rc. istance	Lightning c Includ /Nest hole r branches bod damage biliar Stem /Mushroor	lamage ed bark % c present e/decay girdling ns 🗆	
Ur De Br Ov Pr Cr Re Flu M Lo Lo Co Sa Lig Ca	r planned change in load i balanced crown ead twigs/branches oken/Hangers Number ver-extended branches uning history own cleaned thire duced thire duce	factors Tree LCR 78 % overal med [] ped [] er ad Gum tree ad Gum tree bable [] Frunk — Abnorr Included Cankers/Ga ood decay [] c. Depth	e Defects a % I Max. dia. Max. dia. Raised Lion-tai ee with histo Minor Possible Minor Minor Consider Conks/M F	nd Conditi — Crown iled iled moderate Probable ture/color E Cracks E Sap ooze E ushrooms E Poor taper E	Few No ons Affect n and Bi Cracks Codomina Weak atta Previous Dead/Mis Conks Response e - hazard Immi	ting the Lik ranches - ant Unb achments I branch failu ssing bark e growth dous ificant I collar bu Dead I Ooze I	ried/Noc	d of Fail d codon ghout multiple ærs/Galk artwood - Root t visible Decay Cavity Damage	Alistleta ure hinanco s/Burls decay s anco s anco d roots	ee/Ma	Cavity/ Simila Sapwo Sapwo Conks, rc. istance	Lightning c Includ /Nest hole r branches bod damage biliar Stem /Mushroor	lamage ed bark % c present e/decay girdling ns 🗆	
Ur De Br Ov Pr Cr Re Flu De Co Sa Lig Ca Lea	r planned change in load in balanced crown in ead twigs/branches inoken/Hangers Number ver-extended branches in uning history own cleaned in Thir educed in Top ush cuts in Other ain concern(s) <u>Unbalance</u> indon defect N/A I kelihood of failure Impro- mad on defect N/A I kelihood of failure Impro- ad/Missing bark in pwood damage/decay in thtning damage in Heartwo vity/Nest hole% cinc an° Corrected? concerned to the set of	factors Tree LCR 78 % overal med [] ped [] er ad Gum tree bable [] Frunk — Abnorr Included Cankers/Ga ood decay [] c. Depth	e Defects a _% I Max. dia. Max. dia. Raised Lion-tai ee with histo Minor Possible Minor Minor Conks/M Conks/M Conks/M	nd Conditi Crown iled iled ture/color E Cracks E Sap ooze E ushrooms E Poor taper E	Few No ons Affect n and Bi Cracks Codomina Weak atta Previous Dead/Mis Conks Response e - hazard Immi	ting the Lik ranches - l achments II branch failu ssing bark II branch failu ssing bark II cous ificant II Collar bu Dead II Ooze II Cracks II Root plat	ried/Noc	Vines/M d of Fail d codon ghout multiple kers/Galk artwood - Root t visible Decay Cavity Damage	Alistleta ure hinanco s/Burls decay s anco s anco s accords s co	ee/Ma	Cavity/ Simila Sapwo Sapwo Conks, rc. istance kness	Lightning c Includ /Nest hole r branches bod damage biliar Stem /Mushroor e from trun	lamage ed bark % c present e/decay girdling ns □ k	
Ur De Br Ov Pr Cr Re Flu De Co Sa Lig Ca Lea	r planned change in load in balanced crown in ead twigs/branches inoken/Hangers Number ver-extended branches in uning history own cleaned in Thir educed in Top ush cuts in Other ain concern(s) <u>Unbalance</u> indon defect N/A I kelihood of failure Impro- mad on defect N/A I kelihood of failure Impro- ad/Missing bark in pwood damage/decay in thtning damage in Heartwo vity/Nest hole% cinc an° Corrected? concerned to the set of	factors Tree LCR 78 % overal med [] ped [] er ad Gum tree bable [] Frunk — Abnorr Included Cankers/Ga ood decay [] c. Depth	e Defects a _% I Max. dia. Max. dia. Raised Lion-tai ee with histo Minor Possible Minor Minor Conks/M Conks/M Conks/M	nd Conditi Crown iled iled ture/color E Cracks E Sap ooze E ushrooms E Poor taper E	Few No ons Affect n and Bi Cracks Codomina Weak atta Previous Dead/Mis Conks Response e - hazard Immi	ting the Lik ranches - l achments II branch failu ssing bark II branch failu ssing bark II cous ificant II Collar bu Dead II Ooze II Cracks II Root plat	ried/Noc	Vines/M d of Fail d codon ghout multiple kers/Galk artwood - Root t visible Decay Cavity Damage	Alistleta ure hinanco s/Burls decay s anco s anco s accords s co	ee/Ma	Cavity/ Simila Sapwo Sapwo Conks, rc. istance kness	Lightning c Includ /Nest hole r branches bod damage biliar Stem /Mushroor e from trun	lamage ed bark % c present e/decay girdling ns □ k	
Ur De Br OV Pr Cr Re Flu De Co Sa Lig Ca Le	r planned change in load in balanced crown in ead twigs/branches inoken/Hangers Number ver-extended branches in uning history own cleaned in Thir educed in Top ush cuts in Other ain concern(s) <u>Unbalance</u> read on defect N/A if kelihood of failure Impre- ead/Missing bark in dominant stems in pwood damage/decay in thring damage in Heartway vity/Nest hole% cin- an° Corrected?	factors Tree LCR 78 % overal med [] ped [] er ad Gum tree bable [] Frunk — Abnorr Included Cankers/Ga ood decay [] c. Depth	e Defects a _% I Max. dia. Max. dia. Raised Lion-tai ee with histo Minor Possible Minor Minor Conks/M Conks/M Conks/M	nd Conditi Crown iled iled ture/color E Cracks E Sap ooze E ushrooms E Poor taper E	Few No ons Affect n and Bi Cracks Codomina Weak atta Previous Dead/Mis Conks Response e - hazard Immi	ting the Lik ranches - l achments II branch failu ssing bark II branch failu ssing bark II cous ificant II Collar bu Dead II Ooze II Cracks II Root plat	ried/Noc	Vines/M d of Fail d codon ghout multiple kers/Galk artwood - Root t visible Decay Cavity Damage	Alistleta ure hinanco s/Burls decay s anco s anco s accords s co	ee/Ma	Cavity/ Simila Sapwo Sapwo Conks, rc. istance kness	Lightning c Includ /Nest hole r branches bod damage biliar Stem /Mushroor	lamage ed bark % c present e/decay girdling ns □ k	
Ur De Br Ov Pr Cr Re Flu De Co Sa Lig Ca Re M: 	r planned change in load in balanced crown in ead twigs/branches in	factors Tree LCR 78 % overal med [] ped [] er ad Gum tree bable [] Frunk — Abnorr Included Cankers/Ga ood decay [] c. Depth ark with cc	e Defects a _% II Max. dia. Max. dia. Raised Lion-tai ee with histo Minor Possible Minor Conks/MF codominant s	r branches nd Conditi	Few No ons Affect n and B Cracks Codomina Weak atta Previous Dead/Mis Conks Response re - hazard Immi	ting the Lik ranches - I achments II branch failu ssing bark II branch failu ssing bark II cous ificant II Collar bu Dead II Ooze II Cracks II Root plat Response Main cor	nse celihoo palance throu res Can Hea Can Hea ried/No celifting e growth heern(s)	Vines/M d of Fail d codon ghout multiple cers/Galk artwood artwood cavity Damage Dacay Cavity Damage	Alistleta ure hinanco s/Burls decay decay s anco s anco s aco s co s co s co s co	ee/Ma	Cavity/ Simila Sapwo Sapwo Conks, rc. stance kness	Lightning c Includ /Nest hole r branches bod damage Dillar Stem /Mushroor e from trun llen on po	lamage ed bark % c present e/decay 	
Ur De Br Ov Pr Cr Re Flu M Lo Lo Lo Sa Lig Ca Lig Ca Re M: Lo Lo Lo Lo Lo Lo Lo Lo Lo Lo Lo Lo Lo	r planned change in load in balanced crown in ead twigs/branches inoken/Hangers Number ver-extended branches in uning history own cleaned in Thir educed in Top ush cuts in Other ain concern(s) <u>Unbalance</u> indon defect N/A I kelihood of failure Impro- mad on defect N/A I kelihood of failure Impro- ad/Missing bark in pwood damage/decay in thtning damage in Heartwo vity/Nest hole% cinc an° Corrected? concerned to the set of	factors Tree LCR 78 % overal med [] ped [] er ad Gum tree bable [] Frunk — Abnorr Included Cankers/Ga ood decay [] c. Depth ark with cc	e Defects a _% II Max. dia. Max. dia. Raised Lion-tai ee with histo Minor Possible Minor Conks/MF codominant s	r branches nd Conditi	Few No ons Affect n and B Cracks Codomina Weak atta Previous Dead/Mis Conks Response re - hazard Immi	ting the Lik ranches - I achments II branch failu ssing bark II branch failu ssing bark II cous ificant II Collar bu Dead II Ooze II Cracks II Root plat Response Main cor	nse celihooo palance throu res Canl Hea rised/Noo l celifting e growth ncern(s) defect	Vines/M d of Fail d codon ghout multiple cers/Galls artwood artwood - Root t visible Decay Cavity Damage n Root cr N/A	Alistleta ure hinanco s/Burls decay decay s anco s anco s aco s co s co s co s co	ee/Ma	Cavity/ Simila Sapwo Sapwo Conks, rc. stance kness	Lightning o Includ /Nest hole r branches bod damage bliar Stem /Mushroor e from trun llen on poe	lamage ed bark % c present e/decay 	

-											1	ikeli	ihoo	d									
mber				a	number			Failu	ıre			Impa	act			om M			Cor	seq	uen	ces	Risk
Condition number	Tree part	Conditions of concern	Part size	Fall distance	Target nun	Target protection	Improbable	Possible	Probable	Imminent	Very low	Low	Medium	High	Unlikely	Somewhat) Likely	Very likely) Negligible) Minor) Significant) Severe	rating of par (from Matrix 2
	Crown	Codominant Failure	L	<10'	1,2,3	None	0	0	\odot	O	Q	Q	Q	\underline{O}	\mathbf{O}	Õ	0	Q	$\underline{\circ}$	õ	ğ	<u> </u>	High
1							0	O	0	0	0	O	O	O	0	O	O	O	\mathbf{O}	0	\overline{O}	\overline{O}	
					s h i j		0		0	0	O	0	O	0	0	0	0	Ο	\odot	0	0	O	Lan.
-	Root	Possible por	L	<10'	1,2,3	None	O		\odot	O	O	0	0	\odot	O	0	\odot	0	0	0	0	\odot	High
2	Crown	anchorage					Ō	Ó	O	O	O	O	O	0	0	O	0	0	O	0	0	Ο	
							Ď		Õ	O	O	O	O	0	O	O	0	0	O	0	0	O	
_				1			ň	D	ŏ	Õ	Õ	Õ	Ō	O	O	Ō	O	O	O	0	0	0	
2			<u> </u>				Ĕ	K	10	ŏ	ň	ň	õ	Õ	ň	ñ	Õ	0	O	0	0	O	
3			-	-			K	K	K	K	K	K	K	ŏ	ŏ	K	0	õ	ŏ	õ	Õ	Õ	100
_				1			K	K	K	K	K	K	K	K	K	K	K	K	ŏ	K	K	D	
		ĸ					R	1 C	K	R	K	K	K	K	K	K	K	K	K	K	K	K	
4					-					K	K	K	K	K	K	K	K	K	K	K	F	K	
			1.11			N	C	R		P		C	C	P			U	U	U			V	

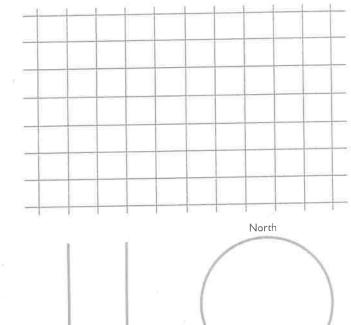
Matrix I. Likelihood matrix.

Likelihood of Failure	Likelihood of Impacting Target						
	Very low	Low	Medium	High			
Imminent	Unlikely	Somewhat likely	Likely	Very likely			
Probable	Unlikely	Unlikely	Somewhat likely	Likely			
Possible	Unlikely	Unlikely	Unlikely	Somewhat likely			
Improbable	Unlikely	Unlikely	Unlikely	Unlikely			

Matrix 2. Risk rating matrix.

Likelihood of	The year	Conseque	ces of Failure	
Failure & Impact	Negligible	Minor	Significant	Severe
Very likely	Low	Moderate	High	Extreme
Likely	Low	Moderate	High	High
Somewhat likely	Low	Low	Moderate	Moderate
Unlikely	Low	Low	Low	Low

Notes, explanations, descriptions Gum has high potential for failure due to crown and anchorage issues



Mitigation options Removal								
-								
Overall tree risk rating	Low 🛛	Moderate 🗖	High 📕	Extreme 🗖	Work priority 1			
Overall residual risk		Moderate 🛛				Recommended inspection interval		
Data Final 🗆 Prelimina	ry Advar	nced assessme	nt needec	🖬 📕 No 🖾 Yes-Typ	pe/Reason			
Inspection limitations	None 🛛 Vi	sibility 🗖 Acce	ss □Vine	s □Root collar	buried Describe			

